CLARK COUNTY TRAILS

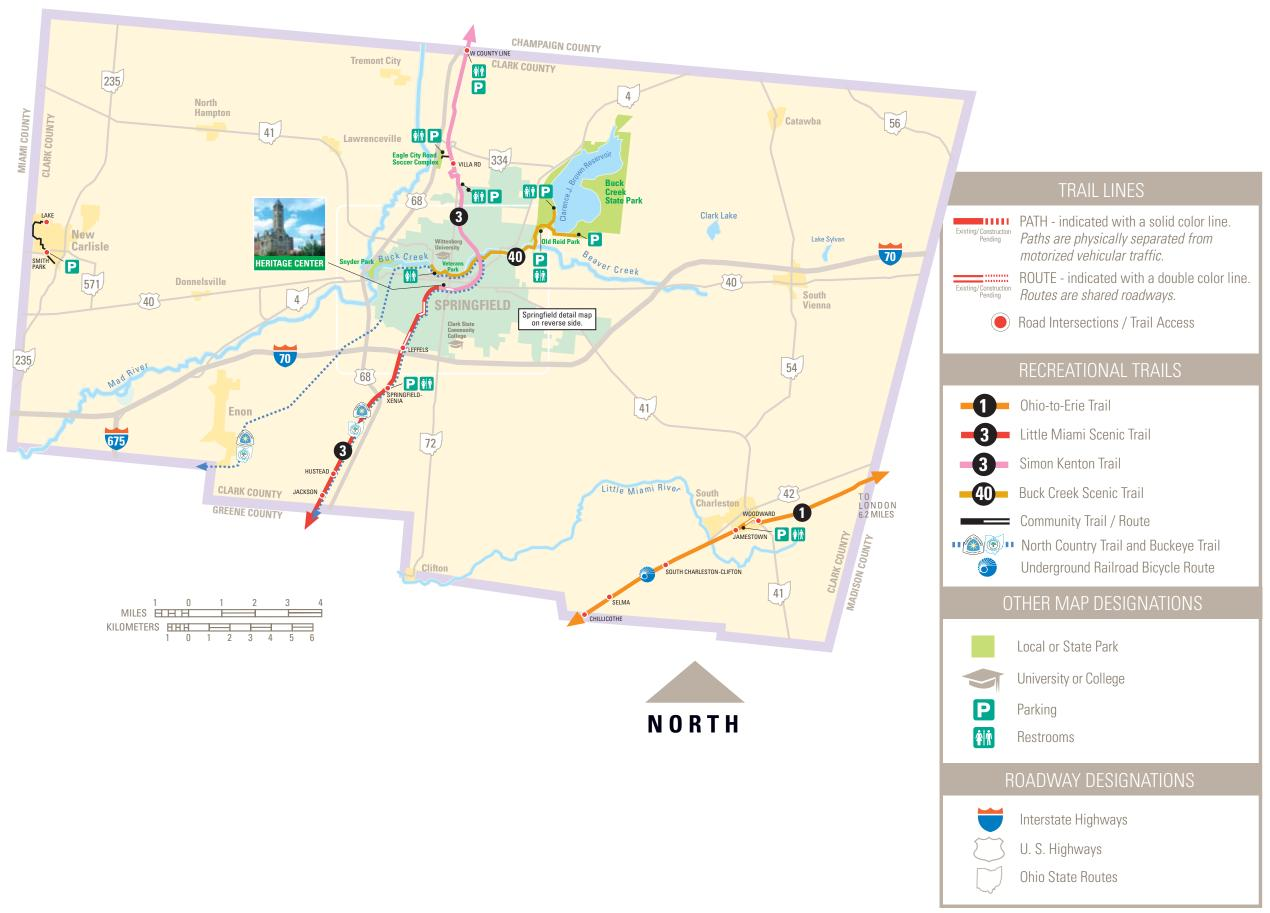
Three recreational trails pass through Clark County. More information about the individual trails can be found on the other side of this map or by visiting www.mvrpc.org/bikeways





One South Main Street Suite 260 Dayton, Ohio 45402

TEL: (937) 223-6323 FAX: (937) 223-9750 TTY/TDD: 800-750-0750 www.mvrpc.org



Information provided as of February 2011.

Ohio-to-Erie Trail



The Ohio-to-Erie Trail passes quickly from the busy urban setting of the City of Xenia into the beautiful rural Greene County countryside. Connecting spurs at Sims Street and Bob Evans Park link the east side of Xenia and the Y.R.C. Baseball complex.

The trail is 12' wide between Xenia Station and Wilberforce-Switch Road, where a 0.9-mile spur connects to Central State, Wilberforce University and the National Afro-American Museum. From there, the 10' ribbon of pavement winds gently through area farm fields and crosses a magnificent wooded gorge with limestone cliffs and mature hardwood forest. This portion of the trail connects one park in Xenia and two parks in Cedarville as part of the 353-mile Ohio-to-Erie Trail. Traveling northeast, the trail connects South Charleston in Clark County through London in Madison County.

Little Miami Scenic Trail



The Little Miami Scenic Trail begins in Milford, in Hamilton County, and travels approximately 70 miles northeast to Springfield, in Clark County. Portions of the Little Miami Scenic Trail parallel the river for which it's named, winding serenely through the beautiful countryside of Southwestern Ohio. Sections of the trail are also part of the statewide Buckeye Trail, the North Country National Scenic Trail and the statewide Ohio-to-Erie Trail.

Simon Kenton Trail




The Simon Kenton Trail extends from the Little Miami Scenic Trail in Springfield and travels north approximately 17 miles to the Urbana YMCA in Champaign County. Along the way is The Depot Coffee House, in a renovated train station.

Buck Creek Scenic Trail

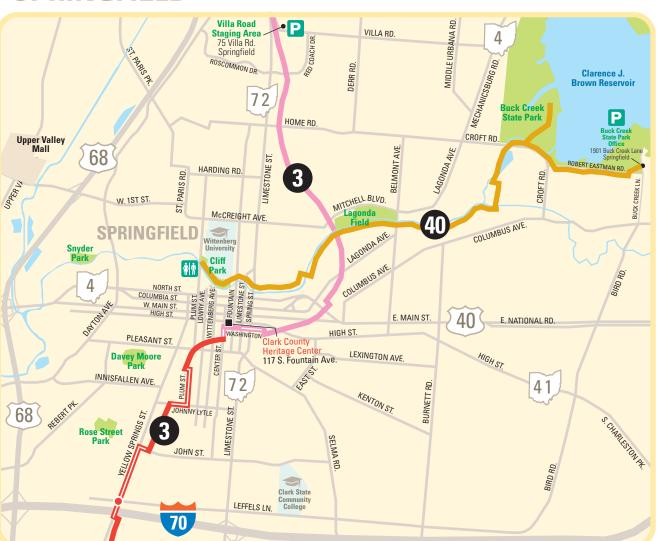


This trail joins Buck Creek State Park with Old Reid Park and ends in Veterans Park, for a scenic 7 mile ride. The trail is 10' wide and highlights the industrial legacy of downtown Springfield.





SPRINGFIELD





One South Main Street Suite 260 Dayton, Ohio 45402

TEL: (937) 223-6323 FAX: (937) 223-9750 TTY/TDD: 800-750-0750 www.mvrpc.org